
|                  | 2 |
|------------------|---|
|                  |   |
|                  |   |
|                  |   |
|                  |   |
|                  |   |
|                  |   |
|                  |   |
| Vireline drawing |   |

## OS reference: 330286 E Eye level: 63.3 m A0 Direction of view: 140° Nearest turbine: 0.6 km

330286 E 1027780 N 63.3 m AOD

Horizontal field of view:53.5° (planar projection)Principal distance812.5 mmPaper size:841 x 297 mmCorrect printed image size:820 x 260 mm Horizontal field of view: Principal distance Paper size:



View flat at a comfortable arm's length

Figure: 6.4.2a RVAA Viewpoint 2: Dale Nisthill Wind Farm

© Crown copyright, All rights reserved (2022). Licence number 0100031673


 OS reference:
 330286 E

 Eye level:
 63.3 m A

 Direction of view:
 193.5°

 Nearest turbine:
 0.6 km


330286 E 1027780 N 63.3 m AOD 193.5° 0.6 km Horizontal field of view:53.5° (planar projection)Principal distance812.5 mmPaper size:841 x 297 mmCorrect printed image size:820 x 260 mm



View flat at a comfortable arm's length

Figure: 6.4.2b RVAA Viewpoint 2: Dale Nisthill Wind Farm

|   |  |   | 4   |
|---|--|---|---|
|   |  |   |   |
|   |  |   |   |
|   |  |   |   |
|   |  |   |   |
| Wireline drawing  |  |   |   |
| OS reference:<br>Eye level:<br>Direction of view:<br>Nearest turbine: | 330286 E 1027780 N<br>63.3 m AOD<br>247°<br>0.6 km | Horizontal field of view:<br>Principal distance<br>Paper size:<br>Correct printed image size: | 53.5° (planar projection)<br>812.5 mm<br>841 x 297 mm<br>820 x 260 mm |



| Vie | w flat at a comfortable arm's length |
|-----|--------------------------------------|
|     |                                      |
|     |                                      |
|     |                                      |
|     |                                      |
|     |                                      |
|     |                                      |
|     |                                      |
|     |                                      |
|     |                                      |
|     |                                      |
|     |                                      |
|     |                                      |
|     |                                      |
|     |                                      |
|     |                                      |
|     |                                      |
|     |                                      |
|     |                                      |
|     |                                      |

Figure: 6.4.2c RVAA Viewpoint 2: Dale Nisthill Wind Farm