


OS reference:

330778 E 1030172 N 119.55 m AOD 188° - 278° 2.736 km

Horizontal field of view: Principal distance

90° (cylindrical projection) 522 mm

Figure 1a CH Viewpoint: St Magnus Way at Costa Head



Direction of view: 8° - 98° Nearest turbine: 2.736 km


330778 E 1030172 N 119.55 m AOD 2.736 km

Horizontal field of view: Principal distance

90° (cylindrical projection) 522 mm

© Crown copyright and database rights 2023 Ordnance Survey 0100031673

Figure 1b CH Viewpoint: St Magnus Way at Costa Head



 OS reference:
 327231 E 102

 Eye level:
 71.98 m AOD

 Direction of view:
 122° - 212°

 Nearest turbine:
 3.133 km

327231 E 1029145 N 71.98 m AOD

Horizontal field of view: Principal distance

90° (cylindrical projection) 522 mm

© Crown copyright and database rights 2023 Ordnance Survey 0100031673

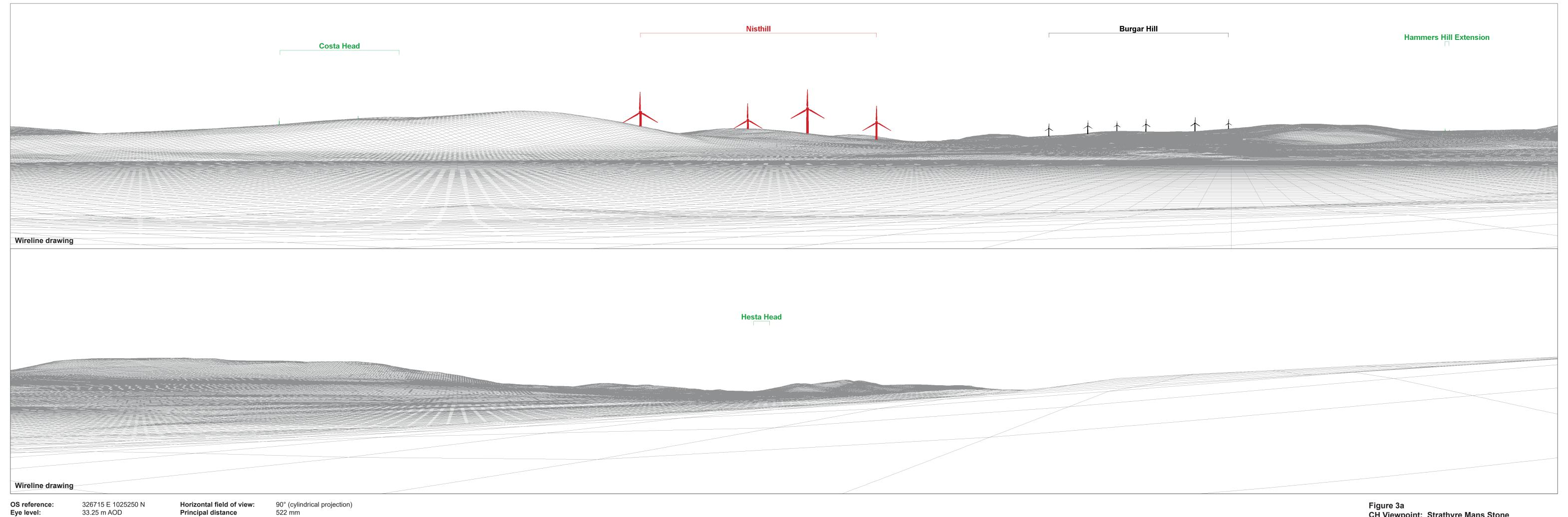
Figure 2a CH Viewpoint: St Magnus Way at Crustan

Brough of Birsay settlement Wireline drawing Costa Head Wireline drawing 327231 E 1029145 N 90° (cylindrical projection) 522 mm OS reference: Horizontal field of view: Figure 2b CH Viewpoint: St Magnus Way at Crustan 71.98 m AOD Principal distance Eye level:

Nearest turbine:


Direction of view: 302° - 32° 3.133 km

© Crown copyright and database rights 2023 Ordnance Survey 0100031673



Direction of view: 64° - 154° 3.750 km Nearest turbine:

© Crown copyright and database rights 2023 Ordnance Survey 0100031673



 OS reference:
 326715 E 102

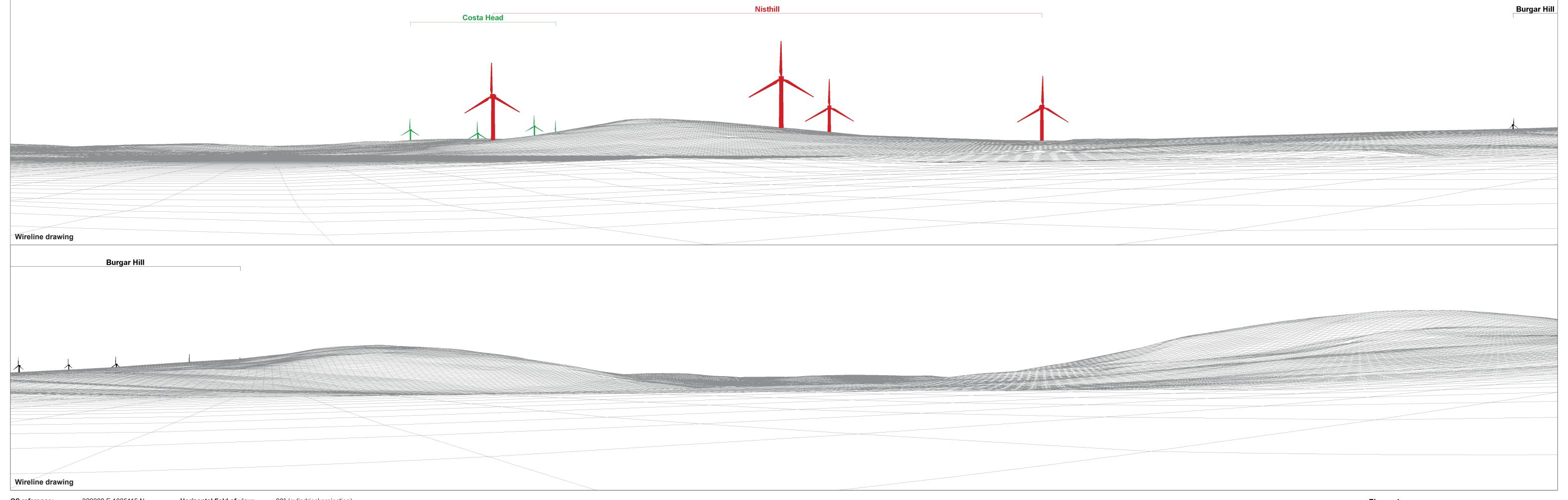
 Eye level:
 33.25 m AOD

 Direction of view:
 244° - 334°

 Nearest turbine:
 3.750 km

© Crown copyright and database rights 2023 Ordnance Survey 0100031673

Figure 3b
CH Viewpoint: Strathyre Mans Stone
(non-designated heritage asset in a field to the east of the St. Magnus Way)



 OS reference:
 329288 E 10

 Eye level:
 30.48 m AOI

 Direction of view:
 30° - 120°

 Nearest turbine:
 2.057 km


329288 E 1025115 N 30.48 m AOD

Horizontal field of view: Principal distance

90° (cylindrical projection) 522 mm

© Crown copyright and database rights 2023 Ordnance Survey 0100031673

Figure 4a CH Viewpoint: St. Magnus Way at Dirkadale Road, Loch of Hundland



Eye level: 30.48 m AOD
Direction of view: 210° - 300°
Nearest turbine: 2.057 km

Horizontal field of view: Principal distance

© Crown copyright and database rights 2023 Ordnance Survey 0100031673

Figure 4b
CH Viewpoint: St. Magnus Way at Dirkadale
Road, Loch of Hundland